

| Contents | Page No. |
|--|-------------------------------------|
| Foreword | 3 |
| Northern Division | 4 |
| Senior Management Structure | 5 |
| 2019/2020 Expenditure Profile | 6 |
| Section 1 - Strategic Road Improvements 1.1 A6 Randalstown to Castledawson Dualling 1.2 A6 Dungiven to Drumahoe Dualling | 7 8 9 |
| Section 2 - Network Maintenance Winter Service | 10 - 25 26 |
| Section 3 - Network Development 3.1 Minor Improvements 3.2 Traffic 3.3 Street Lighting | 27 28 - 29 30 - 39 40 - 43 |
| Section 4 - Network Planning and Highway Structures 4.1 Development Control | 44 45 - 46 |
| 4.2 Maintenance of Structures | 47 - 52 |

Foreword

The Mayor, Aldermen and Councillors Antrim & Newtownabbey Borough Council

I have pleasure in submitting the 2020/21 Annual Report on the work of DfI Roads across the Antrim and Newtownabbey Borough Council Area.

This report details the works completed in the Council area during the 2019/20 year and sets out our proposals for schemes to be undertaken in 2020/21. An update on the two Strategic Road Improvement schemes that are being taken forward in the Division is also provided.

This has been an unprecedented year due to the impact of the Covid-19 pandemic, and there was some disruption to our resurfacing programmes, however, all our contractors have returned to sites and work is progressing well.

Since 2013 the Department's baseline Resource budget has been insufficient to meet its needs and we have relied on in-year funding to deliver core services, including public transport and winter gritting. This continues to be the case for 2020/21. In Capital terms, this year is similar to last year with almost 70% of this budget taken up with committed or priority projects, leaving insufficient budget to meet the Department's responsibilities as custodian of £40 billion of public assets, which includes the Water and Sewerage Network, as well as the Roads and Public Transport systems.

In the current year we are pleased to welcome a similar level of initial funding for Structural Maintenance when compared to last year with £75m allocated of which £12m has been set aside for a 'roads recovery fund'. While this level of investment is welcome it still falls far short of the £143 million required annually to maintain the road network in a reasonable condition.

Capital funding also influences our Structural Maintenance and Local Transport and Safety Measures programmes which in any year are based on available budgets. In 2020/21 additional funding is being made available for walking and cycling and safer routes to schools and this will allow the introduction of part-time 20mph speed limit at 7 schools in the area.

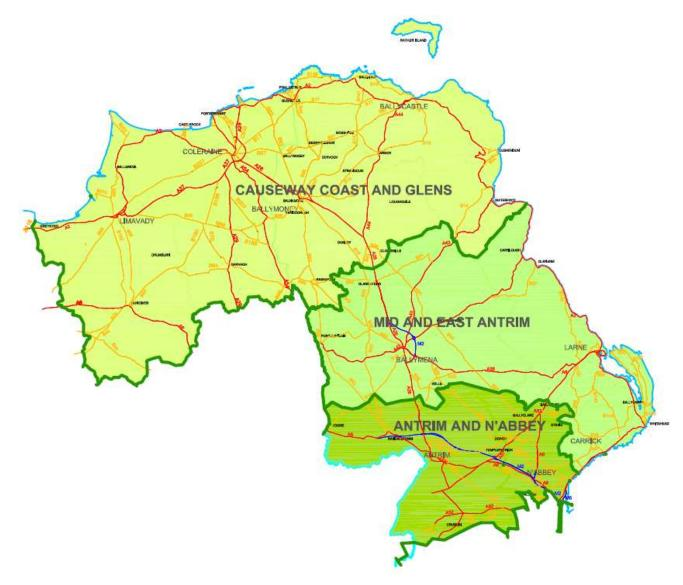
The opening allocation for routine maintenance (Resource funding) is also similar to that for 2019/20 and I am pleased to report that the Minister has allocated sufficient funding to allow a full street lighting repair service for the entire year. While the operation of a limited service continues the funding that is available allows the Department to repair defects greater than 50mm on all roads including low trafficked rural roads and undertake two cuts of grass on roadside verges between April and October. In 2020/21 as in the previous year, we currently aim to maintain the level of service and inspect, and clean where necessary, all gullies once annually.

I would encourage Councillors to use the online fault reporting system on NI Direct to help us manage the road network, and could I finally commend the Council for the good working relationships that are being maintained with my staff in these unusual times.

David Porter Divisional Roads Manager

Northern Division

Northern Division is one of four Client Divisions within Dfl Roads. It spans the local Council areas of Antrim & Newtownabbey, Causeway Coast & Glens and Mid & East Antrim (see map below).



Northern Division is responsible for approximately 5,853km (3,635 miles) of public road and 2,636km of footway, together with 1,328 bridges and 10 park and ride/share sites. We carry out functions under the headings:-

- Strategic Road Improvements Road Improvement Schemes greater than £1.5 million on the strategic road network
- Network Maintenance Maintenance of Roads and Structures
- Network Development Street Lighting and Road Improvement Schemes up to £1.5 million

Network Planning - Development Control and Area Plans

| Divisional Headquarters | Tel: 0300 200 7891 |
|-------------------------|---|
| County Hall | E-mail: dfiroads.northern@infrastructure-ni.gov.uk |
| Castlerock Road | Emergency Tel No: (028) 7035 3202 |
| Coleraine | https://www.nidirect.gov.uk/contacts/contacts-az/dfi- |
| BT51 3HS | roads-northern-division |

Northern Division - Senior Management Structure



David Porter

Divisional Roads Manager





Dawson Wray
Colin Hutchinson
Strategic Road Improvements Managers

Major works schemes; Management of consultants; Large minor works schemes.



Gary Quinn Network Maintenance Manager

Road maintenance; Section Offices; Inspections, Road maintenance standards, Utility street works; Winter service; Structural maintenance planning and programming; Estimates and allocations for all operation & maintenance functional activities.



Alan Keys Network Development Manager

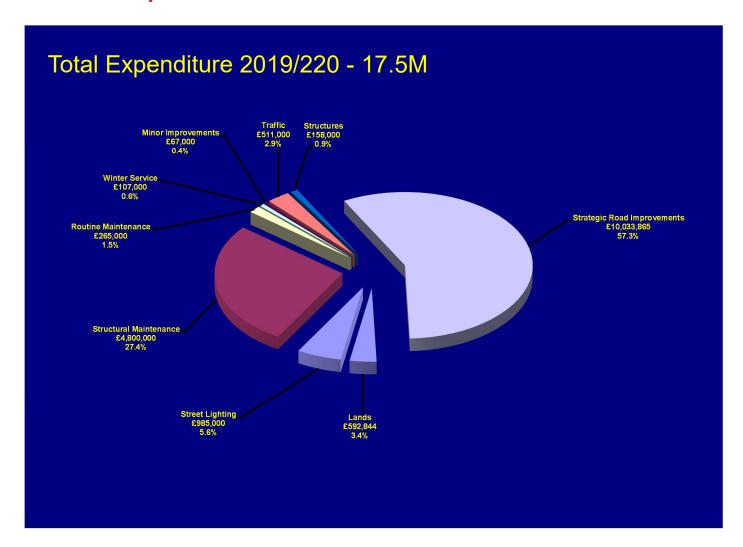
Minor improvements; Traffic management; Street lighting capital & maintenance; Estimates and allocations for local transport & safety measures; On-street parking and Park and Ride/Share parking.



Cathal Brown
Network Planning Manager

Development Control; Private Streets; Area Plans; Forward Planning; Highway structures.

Antrim & Newtownabbey Borough Council 2019/20 Expenditure Profile



Structural Maintenance - Resurfacing, Surface Dressing, Patching and Drainage

Routine Maintenance - Grass cutting, Environmental Work, Gully Emptying, Embankment/Verge Maintenance, Fencing and Car Parks

Winter Service - Gritting, Snow Clearance

Street Lighting - Lighting Provision, Maintenance and Energy

Traffic - Collision Remedial, Traffic Management, Traffic Calming and Transportation

Network Development - Minor Improvements and Safety Barriers Structures - Bridge Maintenance and Bridge Strengthening

Strategic Road Improvements - Major Improvements to Key Transport Corridors

Lands - Acquisition of land for road schemes

SECTION 1

STRATEGIC ROAD IMPROVEMENTS

Senior Staff



Billy Miller

Strategic Road Improvements County Hall Castlerock Road Coleraine BT51 3HS

E-mail: Billy.Miller@infrastructure-ni.gov.uk



Philip McKeown

Strategic Road Improvements County Hall Castlerock Road Coleraine BT51 3HS

E-mail: Philip.McKeown@infrastructure-ni.gov.uk



Colin Cochrane

Strategic Road Improvements County Hall Castlerock Road Coleraine BT51 3HS

E-mail: Colin.Cochrane@infrastructure-ni.gov.uk



Gareth Kerr

Strategic Road Improvements County Hall Castlerock Road Coleraine BT51 3HS

E-mail: Gareth.Kerr@infrastructure-ni.gov.uk

1.1 A6 Randalstown to Castledawson Dualling

(Being dealt with by Dawson Wray)

This scheme will provide a continuous dual carriageway from the western end of the M22, near Randalstown, to the Castledawson Roundabout, reducing journey times and improving road safety. The £185m scheme is 15km / 9 miles long in two main sections each side of the Toome Bypass, and commenced in June 2017.

The completion of the first phase between M22 at Randalstown and Toome last year was a significant milestone for the scheme, and welcome news for the road users in the 22,000 vehicles along the route who are already benefitting from safer, more reliable journeys.

Bellshill overbridge is now substantially complete with traffic running on the new dual carriageway with one lane in each direction between Castledawson roundabout and Brough Road. New shared pedestrian and cycleway overbridges at Castledawson roundabout are now opened which will facilitate active travel in the area. Construction works on the stretch between Brough Road, Hillhead Road and Deerpark Road are well advanced including a short section at the Toome tie-in. The last structure, Hillhead Road overbridge, was completed in January 2020.

Construction works on the stretch between Brough Road, Hillhead Road and Deerpark Road is well advanced including a short section at the Toome tie-in. The last structure, Hillhead Road overbridge, was completed in January 2020.



Castledawson roundabout pedestrian/cycleway overbridges



Final beam lift at Hillhead junction overbridge

Works continue on the Hillhead and Deerpark compact grade-separated junctions and it is planned that traffic will be using these later this year. The laying of bituminous roadbase and binder along these stretches has also commenced. Construction works recommenced on the 18 March 2020 within the sensitive swan area between the Toome Bypass and Deerpark Road.

Covid-19 requirements for social distancing has impacted on work activities, resulting in works being reduced to earthwork only operations up until early May. Earthworks are now substantially complete and other activities such drainage, placing of stone roadbase and fencing have recommenced, adhering to social distancing guidance and public health advice. The Toome to Castledawson section remains on programme to open in 2021.

1.2 A6 Dungiven to Drumahoe Dualling

(Being dealt with by Colin Hutchinson)

Construction of the A6 Dungiven to Drumahoe Dualling Scheme is progressing well with approximately 75% of the earthworks completed to date. In addition, two structures, the Altnagarron Road underbridge and an agricultural underpass, are substantially complete.

Works are also ongoing at a further fourteen structures along the scheme. Beams have been placed at five bridges, including at Owenrigh River near Magheramore Road, which had eight beams installed on the 12 and 13 of February 2020. These are the largest beams to be installed on the project to date, weighing 135 tonnes each.

Significant progress has also been made with the installation of culverts, mainline drainage, access tracks, the Drumahoe Park and Ride, utility diversions, and the first permanent surfacing has been laid on the realigned sections of the Teeavan Road and Magheramore Road.

Several minor side roads are currently closed to facilitate works, including Altnagarron Road, Crock-Na-Brock Road, Gortilea Road, Killunaght Road, Derrychrier Road and Gulf Road (North and South).

The Covid-19 pandemic has disrupted many activities, due to difficulties in the supply chain, social distancing requirements and staff absences. The Department has been working closely with the contractor to mitigate these impacts and the situation has much improved with the recommencement of most activities, although some with a reduced productivity level due to social distancing. Construction is still expected to be completed in 2022.

For further information on the works and Traffic Management is on the scheme website at: https://a6d2d.com/



Beams being installed on the Owenrigh River Bridge

SECTION 2

NETWORK MAINTENANCE

Network Maintenance Manager: Gary Quinn

Supported by:-



Stephen Gardiner

Section Engineer

Antrim & Nourtownship & Section

Antrim & Newtownabbey Section Office 20 Castle Street Antrim BT41 4JE

E-mail: AntrimandNewtownabbey@infrastructure-ni.gov.uk

The emergency telephone number is 03002007891. Flooding can also be reported on the Flooding Incident Line on 0300 2000 100.

Completed Asphalt Resurfacing 2019/20

| Route No. | Road Name / Location | Length (m) |
|-----------|---|------------|
| C27 | Lylehill Road, Templepatrick | 1600 |
| C26 | Long Rig Road, Crumlin | 1650 |
| C26 | Printshop Road, Templepatrick | 2340 |
| B95 | Mallusk Road, Mallusk - Hightown Road to Enterprise Way | 700 |
| B39 | Ballyutoag Hill - Ballyhill Road to Ballyutoag Road | 1200 |
| B95 | Loughanmore Road - Greystone Road to Burnside Road | 1162 |
| C19 | Budore Road - Crumlin Ballyhill Road to Divis Road | 1920 |
| B513 | O'Neill Road - Doagh Road to Knockenagh Avenue | 450 |
| A52 | Belfast Rd - Nutts Corner Roundabout to Boltnaconnel Road | 1585 |
| | Total Completed Asphalt Resurfacing | 12.6km |
| | at a cost of | £2,233,000 |



Mallusk Road - Completed scheme

Progress on Asphalt Resurfacing 2020/21

| Route No. | Road Name / Location | Length (m) | Comments |
|-----------|-------------------------------------|------------|-------------|
| B513 | O'Neill Road, Newtownabbey | 664 | In progress |
| A52 | Belfast Road, Antrim | 1300 | In progress |
| B12 | Main Street, Crumlin | 710 | Planned |
| B95 | Greystone Road Roundabout, Antrim | 400 | Planned |
| C108 | Fountain Hill, Antrim | 933 | Planned |
| C45 | Steeple Road, Antrim | 622 | Planned |
| C30 | M2 off slip to Scullions Road | 100 | Planned |
| U407 | Mill Road, Newtownabbey | 490 | Planned |
| U407 | Arthur Road, Newtownabbey | 405 | Planned |
| U407 | Church Road at Mill Road Roundabout | 210 | Planned |

Completed Resurfacing (Road Recovery Fund) 2019/20

| Route No. | Road Name / Location | Length (m) |
|-----------|---|------------|
| U1087 | Ballygowan Road to Doagh Road, Doagh | 375 |
| U1035 | Ballynacooley Road, at Greenan Road, Toome | 76 |
| C52 | Ballynamullan Road to Carmorn Road, Toome | 312 |
| U424 | Beverley Avenue - Carnmoney Road to Beverley Gardens | 130 |
| U424 | Beverley Crescent - Carnmoney Road to Beverley Gardens | 130 |
| U024 | Beverley Drive - Carnmoney Road to Beverley Park | 70 |
| U424 | Beverley Gardens - Kimberley Road to Beverley Rd | 300 |
| U424 | Beverley Grove - Beverley Gardens to end | 70 |
| U424 | Beverley Park - Beverley Crescent to end | 150 |
| P424 | Beverley Shops Car Park, Newtownabbey | 210 |
| U1130 | Boltnaconnell Road - Belfast Road, Crumlin | 850 |
| U1028 | Carlane Road - Carlane Road (Old School) to Shore Road, Toome | 670 |
| B59 | Doagh Road at Steens Corner (Carncome/Tildarg Kells) | various |
| U1001 | Doone Road, Moneyglass, Toome | 850 |
| B95 | Hightown Road/ Derry Road junction, Newtownabbey | 95 |
| U409 | Inniscarne Drive/ Glenbane Avenue, Newtownabbey | 70 |
| U424 | Kimberley Road - Beverley Road to Ballyduff Road | 390 |
| U1115 | Kirbys Lane – Greenmount, Antrim | 750 |
| U1046 | Magherabeg Road - Pipe Road to Magheralane Road ,Randalstown | 300 |
| U409 | Old Irish Highway, Newtownabbey | 100 |
| C43 | Parkgate Road - Ballynoe Road to Tardree Road, Parkgate | 80 |

Completed Resurfacing (Road Recovery Fund) 2019/20 (cont.)

| Route No. U1137 | Road Name / Location Popular Road, Crumlin | Length (m) 250 |
|--------------------|--|-----------------------------|
| U1031 | Portlee Road - Killyfad Road to Toome | 660 |
| U1033 | Ranaghan Road - Derrygowan Rd to Ballynafey Rd, Toome | 910 |
| U1090 | Ballywee Road At Hollybank Road, Parkgate | 160 |
| U1088 | Ballygowan Road At Hollybank Road, Parkgate | 80 |
| U424 | Ravelston Road - Ballyduff Road To Ravelston Park, Newtownabbey | 200 |
| A57 | Templepatrick Road at Mill Road, Ballyclare | 450 |
| U424 | Waverley Crescent, Newtownabbey - Carnmoney Road to end | 100 |

Total Completed Resurfacing (Roads Recovery Fund) 6.115km

at a cost of £345,000

Templepatrick Road - Completed scheme



Progress on Resurfacing (Road Recovery Fund) 2020/21

| Route No. | Road Name / Location | Length (m) | Comments |
|-----------|-----------------------------------|------------|----------|
| C52 | Ballynamullan Road, Toome | 500 | Complete |
| C52 | Derrygowan Road, Toome | 1400 | Complete |
| C22 | Largy Road, Crumlin | 500 | Complete |
| U1035 | Killyfad Road, Toome | 740 | Complete |
| U1194 | Norfolk Road, Antrim | 250 | Complete |
| U1226 | Derryhollagh Lane, Toome | 453 | Complete |
| U1226 | Derryhollagh Road, Toome | 250 | Complete |
| U1241 | Ballyduggan Villas, Toome | 80 | Complete |
| U1051 | Junction Road, Antrim | 245 | Planned |
| U1116 | Abbey Road, Antrim | 770 | Planned |
| U1116 | Abbey Road, Oldstone, Antrim | 501 | Planned |
| U1197 | Niblock Road, Antrim | 86 | Planned |
| U1198 | Bourlan Road, Antrim | 151 | Planned |
| U1222 | Beechmount Park, Randalstown | 550 | Planned |
| C41 | Ballybracken Road, Ballyclare | 55 | Planned |
| U55 | Old Ballybracken Road, Ballyclare | 385 | Planned |
| U421 | Coole Park, Newtownabbey | 234 | Planned |
| U424 | Ravelston Crescent, Newtownabbey | 434 | Planned |
| U424 | Ravelston Park, Newtownabbey | 145 | Planned |
| U410 | Liscoole Park, Newtownabbey | 370 | Planned |
| U418 | Glebe Road, Newtownabbey | 350 | Planned |

Progress on Resurfacing (Road Recovery Fund) 2020/21 (cont.)

| Route No. | Road Name / Location | Length (m) | Comments |
|-----------|---------------------------------|------------|----------|
| U418 | Carnvue Drive, Newtownabbey | 150 | Planned |
| U405 | Mountainvale Road, Newtownabbey | 253 | Planned |
| U411 | St Annes Crescent, Newtownabbey | 390 | Planned |
| U411 | Queens Drive, Newtownabbey | 110 | Planned |

Completed Resurfacing (Roads Recovery Fund) 4.173km

at a cost of £265,000

Completed Asphalt Footway Resurfacing 2019/20

| Route No. | Road Name / Location | Length (m) |
|-----------|---|------------|
| F419 | Tulleevin Estate, Newtownabbey | 850 |
| F419 | Knockenagh Walk, Newtownabbey | 1300 |
| | Total Completed Asphalt Footway Resurfacing | 2.15km |
| | at a cost of | £150,000 |



Tulleevin Estate - Completed scheme

Progress on Asphalt Footway Resurfacing 2020/21

| Route No. U1187 | Road Name / Location Greystone Estate, Antrim | Length (m) 3750 | Comments Planned |
|------------------------|---|------------------------|-------------------------|
| U1198 | Knockmoyle Drive, Antrim | 1580 | Planned |
| F1198 | Ashgreen, Antrim | 1650 | Planned |
| F1184 | Craigmore Park / Kilbride Gardens, Antrim | 1000 | Planned |
| U1181 | Townparks Estate, Antrim | 800 | Planned |
| U1198 | Novara Park, Antrim | 460 | Planned |
| U1122 | Beechpark, Randalstown | 200 | Planned |

Completed Surface Dressing 2019/20

| Route No. U33_02 | Road Name / Location Ashley Road, Mossley | Length (m) 1118 |
|---------------------|---|---------------------------|
| U43_02 | Ballybracken Road, Doagh | 5713 |
| U15_01 | Ballyearl Road, Mossley | 992 |
| C38_02 | Ballynashee Road, Ballyclare | 1952 |
| U1104_02 | Boghill Road, Templepatrick | 5672 |
| C39_06 | Breckenhill Road, Doagh | 3279 |
| U1096_01 | Bryantang Brae, Doagh | 1061 |
| C73_01 | Castle Road, Ballynure | 1637 |
| U44_02 | Cogry Road, Doagh | 3366 |
| U34_01 | Cullyburn Road, Mossley | 1826 |
| U55_01 | Douglasland Road, Doagh | 675 |
| U53_02 | Drumadarragh Road, Doagh | 2303 |
| U1095_01 | Holestone Road, Doagh | 1495 |
| C31_08 | Irish Hill Road, Mossley | 5072 |
| U31_02 | Kingsmoss Road, Ballyrobert | 1147 |
| U48_01 | Lower Rashee Road, Doagh | 2151 |
| U1091_01 | Old Ballybracken Road, Doagh | 3494 |
| U53_01 | Orpinsmill Road, Ballyclare | 1094 |
| U15_02 | Reahill Road, Mossley | 1580 |
| U45_01 | Rectory Road, Doagh | 1465 |
| C38_01 | Sawmill Road, Ballyclare | 1775 |
| C39_07 | Tildarg Road South, Ballyclare | 1448 |

Completed Surface Dressing 2019/20 (cont.)

| Route No. | Road Name / Location | Length (m) |
|-----------|------------------------------|------------|
| C42_01 | Tildarg Road, Doagh | 7245 |
| U444_10 | Trenchill Avenue, Ballyclare | 321 |
| C37_01 | Springvale Road, Doagh | 1831 |

Total Completed Surface Dressing 60.0km

at a cost of £266,000

Completed Surface Dressing 2020/21

| Route No. | Road Name / Location | Length (m) |
|-----------|--------------------------------|------------|
| U1105 | Gibsontown Road, Templepatrick | 2106 |
| U1104 | Umgal Road, Crumlin | 1296 |
| U1127 | Carn Road, Crumlin | 795 |
| U1127 | Carn Road, Crumlin | 669 |
| C27 | Lylehill Road Lower, Belfast | 534 |
| U1125 | Ballymather Road, Crumlin | 2174 |
| U1126 | Ballyhill Lane, Crumlin | 1886 |
| U1130 | Bolnaconnel Road, Crumlin | 975 |
| U1124 | Grove Road, Crumlin | 1554 |
| C25 | Carmavy Road, Crumlin | 2785 |
| C25 | Carmavy Road, Crumlin | 1881 |
| U1123 | Kilcross Road, Crumlin | 1535 |
| U1131 | Grange Road, Crumlin | 1551 |
| U1130 | Lisnataylor Road, Crumlin | 1532 |
| U1130 | Lisnataylor Road, Crumlin | 1032 |
| U1131 | Straidhaven Road, Crumlin | 1702 |
| U1153 | Greenhill Road, Belfast | 1156 |
| B154 | Carnaghliss Road, Crumlin | 848 |
| B154 | Carnaghliss Road, Crumlin | 2008 |
| U1128 | Calvert Road, Crumlin | 397 |
| U1129 | Ballykennedy Road, Crumlin | 2293 |
| U1133 | Randox Road, Crumlin | 2978 |

Completed Surface Dressing 2020/21 (cont.)

| Route No. U1132 | Road Name / Location | Length (m) 3254 |
|------------------------|-------------------------------|------------------------|
| 01132 | Tullywest Road, Crumlin | 3234 |
| U1131 | Dundesert Road, Crumlin | 1252 |
| U1135 | Ballynadrentagh Road, Crumlin | 764 |
| U1123 | Carmavy Lane, Antrim | 1463 |
| U1121 | Ballysculty Road, Antrim | 2915 |
| C28 | Old Ballyrobin Road, Antrim | 1330 |
| C28 | Old Ballyrobin Road, Antrim | 511 |
| U1122 | Dreenan Road, Antrim | 770 |
| C110 | Killead Road, Antrim | 2000 |
| U1122 | Carmavy Road, Antrim | 129 |

Total Completed Surface Dressing 48.0km

at a cost of £350,000

Completed Drainage Work 2019/20

| Route No. | Road Name / Location | Decription |
|--------------|--------------------------------------|-----------------------------|
| B18 | Roguery Rd at Tompkins Farm | 200 metres of pipe |
| C45 | Steeple Road Junction Lislunnan Road | Access chamber and pipe |
| C48 | Magheralane Road Housing Estate | Culvert replacement |
| U0048 | 20-21 Lower Rashee Rd, Ballyclare | Drainage upgrade |
| C19 | Budore Road, Crumlin | Renew headwalls |
| B95 | Doagh Road, Kingmoss | Gullies and road crossing |
| B95 | Doagh Road, Ballyclare | Repair drainage line |
| B59 | 207 Doagh Road, Newtownabbey | Provide 2 No. gullies |
| U0409 | Old Irish Highway | New gullies and pipe |
| U0421 | Glenariff Park, Jordanstown | New gully |
| U0424 | Ravelston Gardens, Carnmoney | 3 No. new gullies |
| B94 | Hillhead Road | New gully and repair pipe |
| A6 | Antrim Road | Repair gullies and new pipe |
| A57 | Templepatrick Road at garage | Repair gullies |
| B90 | Old Carrick Road | Repair gullies and new pipe |

Completed Drainage Works at a cost of £187,500

Progress on Drainage Work 2020/21

| Route No. | Road Name / Location | Decription | Comments |
|-----------|----------------------|--|----------|
| C22 | Largy Road, Crumlin | Replacement culvert as flood alleviation measure | Planned |

Completed Major Utility Works 2019/20

| Utility | Road Name / Location | Scheme Details |
|----------|---|----------------|
| NI Water | North End, Rashee Rd and Ballyeaston Rd, Ballyclare. | Mains Renewal |
| NI Water | Antrim Road, Templepatrick. | Mains Renewal |
| NI Water | Drumdarragh Road, Newtownabbey. | Mains Renewal |

The details are the best information available to Dfl Roads at this time.

Winter Service

The aim of Winter Service is to ensure, as far as possible, that main road traffic can move safely and freely in wintry conditions by spreading salt at the most effective times. Criteria have been devised to identify the most trafficked roads that carry approximately 80% of traffic and would provide the best cost benefits with the available budget.

The Antrim & Newtownabbey depot (based at Rathmore, Antrim) grits 270km of roads during a scheduled action using 4 gritters. Some of this salting is carried out on routes outside of the Council area and some routes within the Council area are salted by depots from neighbouring Council areas with the aim to achieve optimum operational efficiency and complete a salting action in just over 3 hours, which is a difficult logistical exercise.

Dfl Roads carried out 95 equivalent full salting actions during the 2019/2020 Winter Season in Antrim & Newtownabbey the first action being on 24th October 2019 and the last on 20th March 2020. Approximately 2,546 tonnes of salt was used.

Due to the high costs involved to ensure salting is carried out when necessary and at the appropriate time, Northern Division have 12 Duty Controllers on rota. Controllers make the decision when to salt using a range of information including Met Office forecasts, real time information available from the 21 Dfl Roads maintained weather stations across Northern Ireland and as necessary from scouting reports obtained from staff measuring road surface temperatures.

Information on our salting activities continues to be relayed electronically to the broadcast media to ensure that the latest news on road conditions is available to motorists across Northern Ireland. Additional information, including our winter service leaflet, can be found on our website along with advice on driving in poor weather conditions.

Roads salted network map



SECTION 3

NETWORK DEVELOPMENT

Network Development Manager: Alan Keys

Supported by:-



Sean Mullan

Minor Improvements County Hall Castlerock Road Coleraine BT51 3HS

Tel: 028 7034 1321

E-mail: Sean.Mullan@infrastructure-ni.gov.uk



Noel Fenning

Traffic Management County Hall 182 Galgorm Road Ballymena BT42 1QG

Tel: 028 2566 2517

E-mail: Noel.Fenning@infrastrucutre-ni.gov.uk



Seamus Quinn

Street Lighting County Hall Castlerock Road Coleraine BT51 3HS

Tel: 028 7034 1392

E-mail: Seamus.Quinn@infrastructure-ni.gov.uk

3.1 Minor Improvements

Completed Minor Improvement Schemes 2019/20

Airport Road, Aldergrove, Antrim - New footway - £29,000

This scheme addresses a missing link on Airport Road, from the existing footway on the exit road from the Airport 'drop off' area to the footway at the Filling Station.



Airport Road - Completed Scheme

Progress on Minor Improvement Schemes 2020/21

As a result of funding received from the Dfl Active Travel Branch, the following schemes are being delivered:

Loughbeg Road, Moneyglass, Toome - Footway - £20,000

This scheme will provide a missing link of footway from Roguery Road to Moneyglass Community Centre and will support active travel. The scheme will also rework the radius at Roguery Road to facilitate the movements of large vehicles and prevent overriding of the kerbs.

Budget to carry out Minor Works Improvement Schemes in 2020/21 are limited, however, the following schemes have been designed and are ready to be taken forward to construction, and are dependent on the allocation of funding from the Executive to the Department.

Old Carrick Road, Newtownabbey – footway/cycleway.

This scheme will provide a 3.0m wide footway/cycleway on Old Carrick Road between Doagh Road and Monkstown Road to encourage active travel.

Paradise Walk/Parkgate Road, Templepatrick/Parkgate – footway/cycleway.

A feasibility study is being carried out into the provision of a 3.0m wide footway/cycleway along Paradise Walk, from the existing facility at the Hilton Hotel to the 30mph speed limit sign at Parkgate.

Hydepark Road at Boghill Road, Mallusk

A scheme to widen the Hydepark Road to the west of Boghill Road has been designed and negotiations to purchase the necessary land are currently in progress. The provision of this scheme will allow improvement to the bus services in the Blackrock and Mayfield areas, as well as improving safety for motorists and pedestrians.

3.2 Traffic

Completed Traffic Schemes 2019/20

Traffic Management Schemes.

Shore Road / Doagh Road, Newtownabbey. Traffic Signal upgrade - £60,000.

The traffic signals at the Shore Road / Doagh Road junction in Newtownabbey have now been upgraded. The installation uses new LED lights and low energy equipment, as well as providing Puffin crossing control for pedestrians.

Puffin crossings have a controller which detects pedestrians as they cross the road and extends the pedestrian green crossing time for slower users. There is also pedestrian detection at the kerb side to allow the Puffin to cancel the crossing demand should the button be pushed and the pedestrians move away. This allows for a more efficient operation of the signals both in terms of pedestrian and vehicular flow.







Shore Road / Doagh Road - Completed Scheme

Traffic Calming.

Castle Avenue, Randalstown - Provision of traffic calming measures

As a result of further development in the area, road humps have been provided on Castle Avenue, Randalstown. It is hoped these additional traffic calming measures will discourage unnecessary traffic from Castle Road through to Barnish Road.





Castle Avenue - Completed scheme

Minor Traffic Management Measures

Traffic Signs and Carriageway Markings

The following improvements and additional traffic signs and carriageway markings have been provided.

Knockenagh

Sandyknowes Way

Roundabout (Ballyclare Road)

Glenbroome Park No. 9 Glebe Road West No. 85 Rathmore Drive

Tobar Glen Elmfield Drive

No. 49 Princes Crescent

No. 9 Princes Drive

No. 3 Rural Gardens, Glengormley

Trench Road

Old Manse Rd at Nos.

17, 46, 48, 50, 52, 56, 58, 60, 84 & 86 Circular Road/Chestnut Cottages

McKinney Road Carnreagh Bend

Derry Road, opposite No. 7

No. 4 Wynland Gardens Glengormley

Hazelbank Primary School Doagh Village at Ballymena Rd,

Ballyclare Rd & Burn Rd

A6 Antrim Road

Ballycraigy/Ballyvessy No. 120 Doagh Road

Enterprise Way Circular Road

No. 42 Old Manse Road

Jordanstown Road/Linda Avenue

Abbeyville Street

Antrim Road/Moss Road

Sharonmore Park/Ravelston Avenue Burney's Lane/Derrymore Avenue

No. 10 Wynthorp Grove (Off Woodland Drive)

No. 118 Elmfield Road

Templepatrick Road / Mill Road Ballyclare

The Cairn, Newtownabbey - at the

Junction with Glebe

Station Road 'Link' - at the

Junction with Station Road
Trench Road/Cloughmore Road

Bus Stop markings

Yellow Box

Hatchings to match opposite side Centre Line and Give Way Junction

I Marking I Marking

Replace Lining on Ramps

No Entry

Remove Disabled Bay

'I' Marking 'I' Marking

Double Yellow/Corner Restrictions

'I' Markings
'I' Markings
Double Yellow
Corner Restrictions
Bus Stop Marking

'I' Marking

Bus Stop/Hatching outside school

3No. Yellow Boxes, Hatching extension

Hatching & Slow at warning line

'I' Marking

Give Way, refresh 2No. Give Way and roundabout

Central Hatching

'l' Marking

Corner Restrictions

Yellow Box 'I' Markings Give Way Give Way

Keep Clear markings in front of four garages

'I' Marking

Refresh Junction

Corner restrictions

Corner Restrictions
Corner Restrictions

Traffic Signs and Carriageway Markings (cont.)

Doagh Road/ Monkstown Road

Burnthill Crescent St Bernard School St Mary on the Hill

Fernlea Gardens, Ballyclare

No. 6 Ardcloon Park

Belfry View Newtownabbey No. 15 Ballyfore Gardens

No. 12 Ypres Park No. 26 Station Road

Nos. 4, 6, 8 & 10 Glen Road Nos. 10 & 12 Old Manse Road

No. 1 Carnvue Avenue

Hillview Park/Ballyclare Road

No. 1 Glenn Crescent Glenn Cres/Glenn Rd Ballydonaghy Road

Oriel Road mini roundabout

Steeple Road, Antrim
Ballymena Road, Antrim
Ballyrobin Road, Aldergrove
Hospital Roundabout, Antrim

M2 off Slip

Roguery Road - opposite side to

Go Garage, Toome No. 96 Church St Antrim

Barnish Road Oriel Road

Main Street, Crumlin - at

1st Presbyterian Church entrance

Loanends at School Ballyhill Road - at Carn, Budore & Cranaghliss

Chapel Corner

Oriel Road at Health Centre Orchard Way, Crumlin

Colin Road

Crosshill Road Crumlin

Roughfort Road

Templepatrick Park and Ride

Loanends Gortgill

Mucklerammer Road

Staffordstown Road at Blackrock Road

Staffordstown Road at Chapel

Refresh Junction

Two Junctions and centre line

Keep Clear Markings Keep Clear Markings Corner Restrictions

'I' Marking

Corner restrictions

'l' Marking
'l' Marking
'l' Marking
'l' Markings
'l' Markings

Entrance marking Corner Restrictions Entrance Marking Corner Restrictions

Give way markings at staggered junction

Corner restrictions

Yellow Box

Hatch out Lane on approach to Roundabout

Hatch out right turn pocket Spiral Marking system

Burn off Stop/Give Way advanced marking

Double Yellow lines Entrance marking

40mph Roundels, two Slow Markings

Keep Clear

Keep Clear 40mph Roundels

Edge lining

Lane destination markings

Entrance marking
Corner restrictions

Extension to white lines and deflection arrow

Edge lining and centre line 40mph signage upgrade Additional e-car space

Red patches and additional 40mph sign repeaters Relocation of 40mph signs and additional repeaters

Remove and relocate junction warning sign

Pedestrian – advisory max 40mph and staggered

crossroads junction signs

Pedestrian signs

Traffic Signs and Carriageway Markings (cont.)

Seven Mile Straight/Bernise Road

Neilsbrook Avenue

Ballycriagy Road
Maine Primary School
Cidercourt Road
Springwell Road
Carntall Gardens
Barnish Road
Barnish Road
Burn Road

Springfarm Road Antrim

Mill Road, Crumlin Roguery Road

Lylehill Road

A26 Ballymena Road
Dublin Road/Bridge Street
Craigstown Road at Peter's Bridge
Moira Road, Crumlin at
Ballydonaghy Road
Crosshill Road, Crumlin
Oriel Road, Antrim
Connaught Road, Randalstown
Ballyhill Road, Crumlin

Seven Mile Straight
A6 Castle Road
Maghereagh Road
A26 Lisneavagh Road
Castle Lodge, Randalstown
Barnish Road, Randalstown at
Drumsough Road
M2 off Slip at Hospital Roundabout
Elmfield Road at St Bernards
Ballynure
Elmfield Road at St Bernards
Glebe Road

Marker posts

Priority system removed and replaced with speed

hump and associated signs

Pedestrian signs and pedestrian guard rail

Bollards

Centre line and slows Pedestrian guard rail

Bollards

40mph speed limit

Red patches, 40mph Roundels and slow markings

Relocation of Max 40mph – bend sign Three Slow markings and chevrons signs

also erected

Hatching at junction to reduce width and a

refresh of the existing centreline

Installation of Bollards

50mph speed limit and upgraded speed signs

along the entire route

Pedestrian Guard Rail at St Comgalls, Antrim

Upgrade signs at junction

Marker posts and upgrade of signs

Two advanced directional signs

Road narrows signs, edge lining and centre line Three Patrol Signs on yellow backing boards Danger ahead sign and advisory 30mph signs Five upgraded junction warning signs on yellow

backing boards

Additional 40mph repeater signs Additional 40mph repeater signs

40mph speed limit

Creavery and Randalstown direction signage

30mph signs

Relocation of existing crossroad signs

Large direction sign

Bollards

Playground and Bends signs

School signs on yellow backing boards

Bend/Hump signs

Completed Traffic Schemes 2019/20

Disabled Parking Bays

The following "disabled" parking bays have been provided:-

ANTRIM AREA

Kilbride Gardens, Antrim (2 No.)
Firmount Drive, Antrim
Bush Park, Antrim
Ardclinis Gardens, Antrim
Caulside Park, Antrim
Chaine Court, Antrim
Different Bush Park, Antrim
Tarragon Park, Antrim

NEWTOWNABBEY AREA

Doonbeg Drive, Newtownabbey Rathmore Drive, Newtownabbey Bawnmore Park, Newtownabbey Lacken Gardens, Newtownabbey Princes Avenue, Newtownabbey Willow Park, Newtownabbey

Traffic Control Permits

Traffic Management have assessed and approved 354 applications for Traffic Control Permits in the Council area, to allow work on the carriageway that requires traffic control and has potential to cause traffic impact.

Progress on Traffic Schemes 2020/21

Traffic Management Schemes.

Mallusk Road Puffin Crossing upgrade, Mallusk - £32,000

Work is now complete on the upgrade of the pedestrian crossing to a Puffin crossing, on the Mallusk Road at the Danske Bank. This latest technology allows sensors on the pole tops to detect if pedestrians are crossing slowly and can hold the red traffic light longer if needed. If a pedestrian presses the button but then walks off, then the controller will cancel the request making the lights more efficient for all road users.





Mallusk Road - Completed scheme

O'Neill Road, Newtownabbey - Puffin Crossing upgrade - £27,000

Work is almost complete to upgrade the O'Neill Road pedestrian crossing to a Toucan Crossing. This work is being completed as part of the ongoing resurfacing scheme on O'Neill Road and will provide a controlled crossing for pedestrians and cyclists.



O'Neill Road - On-going scheme

Progress on Traffic Schemes 2020/21 (cont.)

Traffic Management Schemes (cont.)

Langley Hall waiting restrictions, Whiteabbey - £2,000

Legislation been completed to implement limited waiting restriction within the Langley Hall development in Whiteabbey. This area has been used by sixth form pupils at the nearby Belfast High School to park vehicles during the school day, causing difficulties for deliveries. The legislation will now prevent this all day parking and improve access within the development.

A6 Castle Road pedestrian islands, Randalstown - £5,000

Plans are now complete to provide three pedestrian islands at the A6 Castle Road, Randalstown between Castle Lodge and Station Road. These islands will aid pedestrians crossing Castle Road, and also act as a traffic calming feature.

Stopping Up Innishmoyle Green, Antrim - £5,000

Legislation is being progressed to stop up an entrance to Innishmoyle Green, Antrim, to prevent queue jumping during the morning peak.

Part Time 20mph zones outside schools

Infrastructure Minister, Nichola Mallon announced on the 7 September 2020 the roll out of part time 20mph speed limit schemes at 100 schools across Northern Ireland so that parents, children and staff will be safer as they go to and from school. Designs are nearing completion and the enabling legislation will shortly be put in place to allow the new part-time 20mph speed limit measures at schools to be put in place.

At each of the schools, new standard fixed speed limit roundel signs will be erected with flashing amber lights set to come on at the times the reduced speed limit applies. This follows trials at a number of schools to determine the effectiveness of this arrangement. It was found they have a positive impact on the reduction in mean speed.

In line with the Departmental policy an assessment was carried out at each school within the borough and the following schools were selected for the part-time 20mph speed limits.

- 1. Ballyclare High School
- 2. Duneane PS (Toome)
- 3. Moneynick Primary School (Toome)
- 4. Groggan Primary School (Randalstown)
- 5. Edmund Rice College (Glengormley)
- 6. Loanends Primary School (Templepatrick)
- 7. Mallusk Primary School

The Minister is keen to roll the 20mph scheme to more schools in the next financial year. The extent of the roll out will depend on the funding allocated to her department.

Progress on Traffic Schemes 2020/21 (cont.)

Minor Traffic Management Measures

A programme of sign replacement in the Antrim and Newtownabbey area has commenced to replace life expired signs. This programme will continue through the council area as finances permit.

Collision Remedial Measures

High Friction Surfacing, Carn Road/A52 Ballyutoag Road, Nutts Corner. Crumlin - £5,000

Work is underway to provide High Friction Surfacing on the Carn Road at the junction of the A52 Ballyutoag Road. This is intended to provide an early warning to drivers of the junction and improve road safety by enhancing skid resistance at this location.

Traffic Signs and Carriageway Markings

The following improvements and additional traffic signs and carriageway markings have been provided.

Vicarage Gardens, Antrim Vicarage Gardens, Antrim Main Street, Crumlin Orchard Drive, Crumlin

Parkgate Meadows, Parkgate Greenview Avenue, Antrim Castle Avenue, Randalstown

Kilbegs Road, Antrim

Church Road, Randalstown Ballyutoag Road, Crumlin Killead Road, Crumlin Hydepark Road, Mallusk Hightown Park, Mallusk Annas Grove, Mallusk

Rogan Manor, Newtownabbey Sharonmore Park, Newtownabbey

Hollybank Park, Mallusk

Ballyclare Road, Newtownabbey

Church Road, Ballynure Doagh Road, Newtownabbey Rashee Road, Ballyclare

Glenwell Mews, Newtownabbey Glenwell Mews, Newtownabbey

Parkmount Road, Mallusk

Whiteabbey

Corner restrictions

'I' Marking

Realignment of Centreline

Centre line and Giveway markings

Corner restrictions
Parking bays

Give way markings – centreline Centreline and junction refresh Giveway refresh and hatching 100m of High friction surfacing

Sign relocation

Additional 40mph repeaters No Through Road Sign No Through Road Sign Corner Restrictions Hatching and Give Way

Give Way

Keep Clear markings Two Slow markings Two Patrol markings 30mph Roundel Corner restrictions Give Way sign

Parking bays and hatching footways

Waiting restriction signage

Disabled Parking Bays

To date the following "disabled" parking bays have been provided:-

ANTRIM AREA

Firmount Drive, Antrim Tobergill Gardens, Antrim

NEWTOWNABBEY AREA

Beverley Shopping Centre, Newtownabbey Rashee Road, Newtownabbey

Traffic Control Permits

To date Traffic Management have assessed and approved 800 applications for Traffic Control Permits in the Council area, to allow work on the carriageway that requires traffic control and has potential to cause traffic impact.

3.3 Street Lighting

The total number of lights in the council area is now 24,126. The Minister has allocated funding this year to ensure a full 12 month repair service can be provided.

We would encourage public representatives to let us know about any street lighting defects online at http://www.nidirect.gov.uk/street-lighting-and-reporting-a-fault. You may also report these by phoning 03002007899.

Completed Street Lighting Schemes 2019/20

| Area | Location | No. of lights working | Scheme Type |
|--------------|---------------------------|--------------------------|--------------|
| Randalstown | Ballygrooby Roundabout | 44 | Upgrade |
| Newtownabbey | Corrs Corner Roundabout | 23 | Upgrade |
| Newtownabbey | Shore Road | 17 | LED Retrofit |
| Newtownabbey | Ballyhenry Road | 48 | LED Retrofit |
| Newtownabbey | Circular Road | 38 | LED Retrofit |
| Newtownabbey | Antrim Road | 96 | LED Retrofit |
| Newtownabbey | Prince Charles Way | 134 | LED Retrofit |
| Antrim | Greystone Road | 92 | Upgrade |
| Antrim | Belfast Road | 36 | LED Retrofit |
| Randalstown | Craigstown Road | 12 | LED Retrofit |
| Crumin | Crosshill Road | 6 | LED Retrofit |
| Newtownabbey | Bleach Green Avenue | 54 | LED Retrofit |
| Ballyclare | Green Road | 12 | LED Retrofit |
| Newtownabbey | Wynnland and Carnvue Area | 158 | LED Retrofit |
| Newtownabbey | Carn Way | 12 | Upgrade |

Completed Street Lighting Schemes 2019/20 (cont.)

| Area | Location | No. of lights working | Scheme Type |
|--------------------|-----------------------------|--------------------------|--------------|
| Ballyclare | Ballycorr Road | 16 | Upgrade |
| Templepatrick | Carnbank | 7 | Upgrade |
| Antrim | Steeple Road | 5 | Upgrade |
| Antrim | Rathenraw Industrial Estate | 21 | Upgrade |
| Crumlin | Cidercourt Drive & Park | 10 | Upgrade |
| Newtownabbey | Carnmoney Road | 31 | LED Retrofit |
| Newtownabbey | Monkstown Road | 47 | LED Retrofit |
| Newtownabbey | Monkstown Avenue | 20 | LED Retrofit |
| Newtownabbey | Old Carrick Road | 38 | LED Retrofit |
| Newtownabbey | Carnmoney Road North | 31 | LED Retrofit |
| Newtownabbey | Doagh Road | 106 | LED Retrofit |
| Antrim | Greenmill | 6 | LED Retrofit |
| Newtownabbey | Beverley Road | 14 | LED Retrofit |
| Newtownabbey | Fairview Road | 56 | LED Retrofit |
| Newtownabbey | Ferndale & Richmond Area | 172 | LED Retrofit |
| Newtownabbey | Cloughfern Avenue | 10 | LED Retrofit |
| Antrim | Seven Mile Straight | 30 | LED Retrofit |
| Ballyrobert | The Longshot | 7 | LED Retrofit |
| Ballyrobert | Mossley Rd/Ballyrobert Road | 30 | LED Retrofit |
| Total number of la | interns installed | 1948 | |

Progress on Street Lighting Schemes 2020/21

| Location | Scheme Type | Number of Units | Progress |
|-------------------------------------|--------------|--------------------|-------------|
| Greystone Road, Antrim. Phase 1 | New Scheme | 38 | Complete |
| Greystone Road, Antrim. Phase 2 | New Scheme | 16 | Complete |
| Ballycorr Road, Ballyclare | New Scheme | 16 | Complete |
| Ashgreen, Antrim | New Scheme | 10 | Complete |
| Castle Street, Antrim | New Scheme | 7 | Complete |
| Greenview Drive & Court, Ballyclare | New Scheme | 8 | Complete |
| Ballyrobert | LED Retrofit | 100 | Complete |
| Carnmoney Area, Newtownabbey | LED Retrofit | 271 | Complete |
| Jordanstown Area, Newtownabbey | LED Retrofit | 134 | Complete |
| Dunsilly Roundabout, Antrim | New Scheme | 52 | In Progress |
| Cidercourt Road, Crumlin | New Scheme | 28 | In Progress |
| Camlin Park, Crumlin | New Scheme | 5 | In Progress |
| Alderpark, Antrim | New Scheme | 9 | In Progress |
| Ballyclare | LED Retrofit | 496 | In Progress |
| Parkgate | LED Retrofit | 127 | In Progress |
| Ballynure | LED Retrofit | 167 | In Progress |
| Crumlin | LED Retrofit | 242 | In Progress |
| Rathmore Road, Dunadry | New Scheme | 12 | Proposed |
| Mallusk Road, Newtownabbey | New Scheme | 35 | Proposed |
| Station Road, Newtownabbey | New Scheme | 40 | Proposed |
| Cunningham Way, Antrim | New Scheme | 22 | Proposed |
| Rathbeg Roundabout, Antrim | New Scheme | 48 | Proposed |

Progress on Proposed Schemes 2020/21 (cont.)

| Location | Scheme Type | Number of Units | Progress |
|--------------------------------|--------------|--------------------|----------|
| The Birches, Doagh | New Scheme | 5 | Proposed |
| Altnacreeve Park, Newtownabbey | New Scheme | 21 | Proposed |
| Bramble Avenue, Newtownabbey | New Scheme | 10 | Proposed |
| Bramble Park, Newtownabbey | New Scheme | 4 | Proposed |
| Sorrell Park, Newtownabbey | New Scheme | 3 | Proposed |
| Sorrell Avenue, Newtownabbey | New Scheme | 8 | Proposed |
| Sorrell Drive, Newtownabbey | New Scheme | 3 | Proposed |
| Burnet Drive, Newtownabbey | New Scheme | 4 | Proposed |
| Burnet Avenue, Newtownabbey | New Scheme | 6 | Proposed |
| Burnet Close, Newtownabbey | New Scheme | 4 | Proposed |
| Burnet Park, Newtownabbey | New Scheme | 3 | Proposed |
| Glengormley Area, Newtownabbey | LED Retrofit | 200 | Proposed |
| Toomebridge | LED Retrofit | 100 | Proposed |
| Randalstown | LED Retrofit | 50 | Proposed |
| Templepatrick | LED Retrofit | 100 | Proposed |
| Dunadry | LED Retrofit | 70 | Proposed |
| Ballycraigy Road Area, Antrim | LED Retrofit | 140 | Proposed |
| Greystone Road Area, Antrim | LED Retrofit | 200 | Proposed |
| Kilbegs Road Area, Antrim | LED Retrofit | 300 | Proposed |
| Antrim Town Central | LED Retrofit | 500 | Proposed |
| Total number of | 3602 | | |

SECTION 4

NETWORK PLANNING &

HIGHWAY STRUCTURES

Network Planning and Highway Structures Manager: Cathal Brown

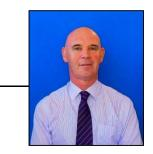
Supported by:-



David McQuitty

Development Control and Private Streets County Hall 182 Galgorm Road Ballymena BT42 1QG

E-mail: David.McQuitty@infrastructure-ni.gov.uk



Raymond Scott

Highway Structures County Hall Castlerock Road Coleraine BT51 3HS

E-mail: Raymond.Scott@infrastructure-ni.gov.uk

4.1 Development Control

Planning Applications

The Council forward planning applications to the Development Control Section of the Department for scrutiny of the road issues, including access arrangements, parking standards and provision, and road layout and geometry. The road widths, radii, gradients, drainage and other construction data are checked against departmental standards. Development Control also checks the visibility splays and forward sight distances at the vehicle access points.

The Private Streets Order 1980 is applied if the street is to become public and maintained by the Department. The Development Control Section determines the area to be adopted, calculates the bond amount, arranges the supervision of the construction of the private street and, following satisfactory completion of the streets by the developer, and arranges for adoption into the public road network. In certain circumstances, the Department can take enforcement action to ensure completion of the street.

Other work includes Property Enquiries, Planning Appeals and the approval of road access works under the terms of the Roads (Northern Ireland) Order 1993.

During the period 1 April 2016 to 31 March 2020 Development Control Section dealt with:-

| Planning Applications | 724 |
|---|-----|
| Pre-Planning Enquiries | 825 |
| Planning Applications involving Private Streets Order | 23 |

Adoptions 2019/20

The Department adopted a total of 3,338m of carriageway and 843m of footway.

The Developments adopted are listed below:

| Development | Carriageway (m) | Footway (m) | Date |
|------------------------------|-----------------|-------------|----------|
| The Old Surgery, Ballynure | 43 | 0 | 04/04/19 |
| Meadowbank Farm, Jordanstown | 80 | 0 | 11/04/19 |
| Dermont Crescent, Mallusk | 60 | 0 | 12/04/19 |
| Glenview Park, Newtownabbey | 175 | 0 | 19/04/19 |
| Shelling Grange, Crumlin | 88 | 60 | 10/05/19 |
| Anna's Grove, Newtownabbey | 86 | 0 | 10/05/19 |
| Vicarage Gardens, Antrim | 0 | 55 | 31/05/19 |
| Wells Gate, Newtownabbey | 220 | 35 | 31/05/19 |

Adoptions 2019/20 (cont.)

| Development | Carriageway (m) | Footway (m) | Date |
|--------------------------------|-----------------|-------------|----------|
| Windrush Manor, Antrim | 244 | 0 | 20/06/19 |
| Jubilee Hall, Doagh | 117 | 80 | 08/07/19 |
| Old Bleach Villas, Randalstown | 245 | 0 | 24/07/19 |
| Craighill Park, Ballyclare | 940 | 70 | 13/08/19 |
| Glenavna, Newtownabbey | 160 | 0 | 28/10/19 |
| The Willows, Crumlin | 54 | 168 | 06/11/19 |
| Aylesbury, Newtownabbey | 540 | 0 | 13/11/19 |
| Roughfort, Ballyclare | 0 | 46 | 14/01/20 |
| Waterside View, Jordanstown | 62 | 0 | 23/01/20 |
| Glenavna, Newtownabbey | 75 | 0 | 27/01/20 |
| Orwood Mews, Newtownabbey | 54 | 0 | 27/01/20 |
| Sealstown Road, Mallusk | 10 | 255 | 27/01/20 |
| Glebe Road East, Newtownabbey | 0 | 74 | 06/02/20 |
| Manse View, Crumlin | 85 | 0 | 24/02/20 |



Waterside View, Jordanstown

4.2 Maintenance of Structures

The Structures Section manages the 1,327 bridges and culverts with a span of 1.8m and greater within the Division. There are 257 of these structures in the Antrim & Newtownabbey council area. Smaller structures are managed by the local Section Office. A further 40 bridges on or over the M2 and M22 Motorways are maintained by HMM, the Design, Build, Finance and Operate Company responsible for a large part of the motorway network.

Completed Maintenance of Structures 2019/20

| Route No. | Name | Description | Cost |
|------------------------|--------------------------------|--|---------|
| | | | |
| B59 Station Road | Bessy Gras Bridge, Doagh | Rebuilt section of tilting retaining wall on Doagh side of bridge. | £45,005 |



Completed Scheme - Bessy Gras Bridge, Doagh

Completed Maintenance of Structures 2019/20 (cont.)

| Route No. | Name | Description | Cost |
|----------------------------|---------------------------------------|---|---------|
| B518 Styles Way | Parkhall Bridge, Antrim | Replaced and repaired damaged sections of metal railings. | £10,044 |
| B56 Ballyrobert Road | Ballyrobert Bridge, Ballyrobert | Removed vegetation and re-pointed. Raised parapet and repaired copings as necessary. | £4,293 |
| C38 Sawmill Road | Sawmill Bridge, Ballyclare | Removed debris and repaired undermined abutments. | £786 |
| A2 Shore Road | Shore Road Bridge | Repaired invert and raised masonry parapet. | £6,606 |
| A6 Antrim Road | Dunadry Bridge, Dunadry | Repair parapets and replace copings. | £1,557 |
| C49 Barnish Road | Barnish Bridge, Randalstown | Repaired damaged masonry bridge parapet. | £15,776 |
| C24 Dublin Road | Upper Bridge, Antrim | Repaired damaged masonry bridge parapet. | £880 |
| C19 Ballyhill Road | Clady Bridge, Crumlin | Rebuilt damaged bridge parapets. | £1,980 |
| C22 Largy Road | Glenfield Bridge, Crumlin | Repaired scoured invert and wing wall. Removed vegetation and re-pointed parapets. | £2,830 |
| U41 Rushvale Road | Rushvale Bridge, Ballyclare | Removed vegetation and re-pointed. Repaired parapet and wingwall. Piped open drain. | £3,496 |
| U76 Cherryhill Road | Ballynoe Bridge, Antrim | Removed vegetation and re-pointed. Repaired parapet and cutwater. | £4,060 |

Completed Maintenance of Structures at a total cost of £97,313

Progress on Maintenance of Structures 2020/21

| Route No. | Name | Description | Cost | Progress |
|-----------|---|--|---------|----------|
| A8 | Ballyclare Jct Bridge, Larne Road, Mossley | Upgraded parapet to meet current standards. | £70,000 | Complete |
| U53 | Orpinsmill Bridge Orpinsmill Road, Ballyclare | Removed vegetation from parapet and wingwall. Repair scoured invert and apron | £1,062 | Complete |
| B59 | Ballyvoy Bridge, Ballymena Road, Doagh | Removed vegetation and re-pointed. Repaired parapets and coping. Concreted verges. | £4,377 | Complete |
| U68 | Scoboa Bridge Ladyhill Lane, Antrim | Removed trees and vegetation. Repaired crack and scour at wingwall. | £523 | Complete |
| C51 | Drumaslough Bridge Church Road, Toome | Removed vegetation. Repaired headwalls, wingwalls and section of wooden fence. | £6,209 | Complete |
| U27 | Ballynamullan Bridge Cargan Road, Toome | Rebuilt downstream parapet. Removed vegetation. | £3,642 | Complete |
| B95 | Burnside Bridge Loughanmore Rd, Antrim | Remove silt from structure. Repair and repaint metal parapet railings. | £10,000 | On site |
| A2 | Shore Road Bridge Shore Road, Whiteabbey | Upgrade parapet on upstream side. Repair undermining at column and cutwater. | £6,000 | On site |

Progress on Maintenance of Structures 2020/21 (cont.)

| Route No. | Name | Description | Cost | Progress |
|-----------|--|--|---------|-----------|
| B59 | Mossley Halt Doagh Road, Mossley | Repair concrete bridge deck and soffit. | £70,000 | At design |
| A26 | Muckamore Bridge Oldstone Road, Antrim | Remove vegetation and re-point. Repair cutwaters and aprons. | £15,000 | At design |

Completed Maintenance of Structures, to date, at a total cost of £85,813

Completed Road Restraint System Upgrade 2019/20

| Road No. | Name | Description | Cost |
|----------|-----------------------------------|---|---------|
| C45 | Steeple Road, Antrim at subway | Upgraded 104m of Vehicle Restraint System and built small length of retaining wall to meet current containment standards. | £28,451 |

Completed Road Restraint Systems Upgraded at a total cost of £28,451



Steeple Road - Completed Scheme

Progress on Road Restraint System Upgrade 2020/21

| Road No. | Name | Description | Cost | Progress |
|----------|--------------------------------|--|----------|-----------|
| C45 | Steeple Road, Antrim | Upgraded 240m of vehicle restraint system to meet current standards | £37,556 | Complete |
| B39 | Seven Mile Straight, Antrim | Upgrade vehicle restraint system to meet current standards | £20,000 | On site |
| U1192 | Technology Park, Antrim | Upgrade vehicle restraint system and bridge parapets to meet current standards | £180,000 | At design |

Completed Road Restraint Systems Upgraded, to date, at a total cost of £37,556