### Bathing Water Profile

## **Kilclief**

May 2022



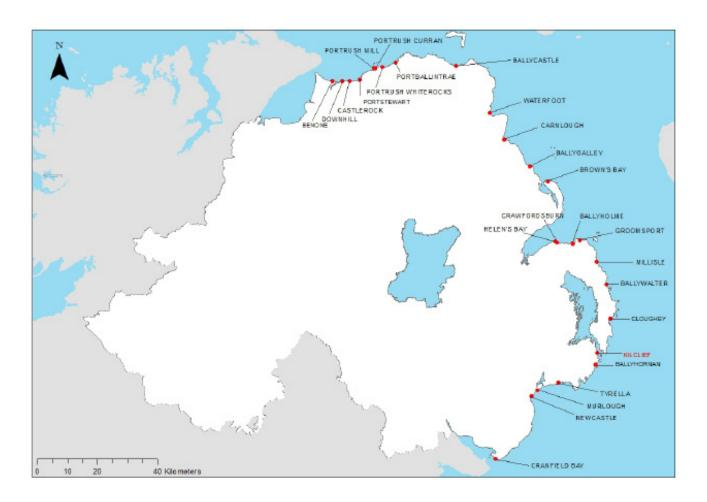


Sustainability at the heart of a living, working, active landscape valued by everyone.





#### **Map of Northern Ireland's Bathing Waters 2022**



#### **Background to Bathing Water Profiles**

This is one of a series of profiles which cover all 26 of Northern Ireland's identified bathing waters. These are the most popular of our bathing areas and have been 'identified' as part of a network of European bathing sites.

The purpose of the bathing water profile is to help the bather to make an informed choice before bathing. The profile gives information on the physical, geographical and hydrological characteristics of the bathing water while assessing the possible pollution risk at the site. Bathing water profiles are a requirement, under the Quality of Bathing Water Regulations (Northern Ireland) 2008 (<a href="https://www.daera-ni.gov.uk/articles/bathing-water-quality">www.daera-ni.gov.uk/articles/bathing-water-quality</a>). It is our intention to review the profiles annually.

All of our bathing waters are monitored during the bathing season. In Northern Ireland the season runs between 1st June and 15th September each year. Bathing waters are tested for bacteria which indicate faecal contamination. Results are published weekly to bathing water operators and to the NI Direct website (www.nidirect.gov.uk/articles/bathing-water-quality). Waters are then classified annually as Excellent, Good, Sufficient or Poor, as defined by the Quality of Bathing Water Regulations (Northern Ireland) 2008.

#### **Key Information**

**Bathing Water Name** Kilclief Bathing Water

Location UK/Northern Ireland/County

Down/South Down Coast

Year of identification 2018

Local council area Newry, Mourne and Down

District Council

Bathing Water Newry, Mourne and Down

Operator District Council

Description of Sand and rock approximately bathing beach 0.7 kilometres in length

Monitoring Point Northern end of bathing

water, J59854582 (Map 2)

## A Description of Kilclief bathing water and the surrounding area

Kilclief bathing water is located on the Lecale peninsula, on the east coast of County Down. The beach is approximately 0.8kms in length, with a northern sandy area of 0.2km and a rocky southern area of approximately 0.6km. A rocky headland and path way separate the two areas.

The northern bathing area is backed by a number of houses and then a main road. The southern bathing area is backed by a narrow strip of grass and a minor B road. A car park and picnic area are located at the northern end, as is Kilclief Castle which is a popular tourist attraction. Cars are also able to park at a layby along the road at the southern bathing area.

The small village of Kilclief is inland from the bathing area, although there are some other residential properties, possibly farms, dotted along the minor road adjacent to the southern part of the bathing area.

The catchment area of the bathing water is mainly improved grassland with arable farming.

The bathing area is within the following designated sites: Strangford Lough ASSI, Strangford Lough Special Area for Conservation, Strangford Lough Special Protected Area, Strangford and Lecale Area of Outstanding Natural Beauty and Strangford Lough RAMSAR site, all of which afford the area environmental protection.

#### **Bathing Water Quality at Kilclief**

Kilclief bathing water was identified in 2018. Monitoring and reporting is carried out by DAERA Marine and Fisheries Division.

#### Kilclief Bathing Water Quality 2018-2021



This classification is based on a statistical assessment of results from the last four years. Bathing Waters are classified as Excellent, Good, Sufficient or Poor.

All of Northern Ireland's water quality objectives are set out in the River Basin Management Plan (www.daera-ni.gov.uk/topics/water/river-basin-management). Within the Programme of Measures in the River Basin Management Plan are a number of measures which relate directly to the protection of bathing waters.

# Potential sources of pollution and measures to reduce the impact at the bathing water

It should be noted that weekly classification at Kilclief bathing water is generally Good or Excellent.

The potential sources of pollution have been split into three main categories. These are waste water (sewage) treatment works discharges, waste water systems in urban areas and rural source pollution, including agriculture.

DAERA Marine and Fisheries Division work with NIEA and other Departments to identify and resolve sources of pollution.

#### **Waste Water**

The majority of sewage generated in this area is pumped to Strangford waste water treatment works which is approximately 4kms to the north of the bathing water.

Kilclief beach does not have a large urban area and therefore may not be affected by this source of diffuse pollution. However the nearby residential area of Kilclief village has the potential to effect water quality during and after periods of prolonged or heavy rainfall. In the event of very heavy rainfall a collection system may not be able to deal with all the flow received. A portion of the contents of the collection system may overflow to a waterway under storm conditions. This is why there is general advice not to bathe during or up to 2 days after such rain.

The municipal collection and treatment of waste water has the potential to cause pollution because all combined collection systems must be designed to overflow in periods of extreme wet weather or following failure of the system. If systems are not designed in that way, then sewers may overflow into residential areas. Within the Kilclief area there are wastewater pumping stations with associated emergency overflows as shown on Map 1.

In order to reduce the potential for pollution in the water environment from these systems NIEA requires that all current and proposed systems meet the requirements of the Urban Waste Water Treatment Regulations (Northern Ireland) 2007 (<a href="https://www.daerani.gov.uk/articles/urban-waste-water">www.daerani.gov.uk/articles/urban-waste-water</a>) and the Water Environment (Water Framework Directive) Regulations (Northern Ireland) 2017.

During the expansion of any urban area, there is the potential for misconnections between the sewer system and surface drains, which may allow untreated wastewater to enter the water environment. When these become apparent, NIEA pursues them as pollution incidents.

A further measure in tackling urban pollution is through the use of sustainable urban drainage systems (SUDS), which NIEA encourages through its SUDS Strategy. Other measures include compliance with the Northern Ireland Water Order 1999 and implementation of Pollution Prevention Guidelines (www.netregs.org.uk/library of topics/pollution prevention guides.aspx).

#### **Agriculture and rural activities**

Agriculture accounts for approximately 70% of the total Northern Ireland land area of 1.4 million hectares, and characterises much of the rural landscape. The agricultural industry is predominately grass based, with grazing livestock accounting for more than two-thirds of the gross industry output. Agriculture and the agri-food sector makes a very important contribution to the economy of Northern Ireland.

The most significant pressures on water quality are from the release of the nutrients phosphorous and nitrogen from agricultural sources. Agriculture can

also give rise to sediment entering waters due to the damage caused to river banks and lake shores by livestock trampling and from other types of land disturbance e.g. ploughing and overgrazing. Agricultural activities are also a source of certain microbial vectors causing human illnesses including cryptosporidium and e-coli bacteria which can be an issue in bathing water areas. Other pressures from agriculture include the contamination of waters from hazardous chemicals, such as pesticides and sheep dip.

The Nitrates Action Programme and the Phosphorous Regulations have been revised and combined into the **Nutrients Action Programme (NAP) 2019-2022.** The Nutrient Action Programme (Amendment) Regulations (Northern Ireland) 2019 came into operation on 15 October 2019. The revised NAP has new measures to promote more efficient nutrient management and best practice.

The **Knowledge Advisory Service (KAS)** was set up in April 2018 as a single advisory service aimed at supporting Northern Ireland's farm and food businesses.

The **Environmental Farming Scheme (EFS)** is DAERA's agri-environment scheme under the Rural Development Programme 2014-2022. EFS has been designed to address specific environmental needs, primarily relating to biodiversity and water.

A **Soil Nutrient Health Scheme (SNHS)** for Northern Ireland has been launched in 2022 and will run for 4 years. The Scheme is a soil sampling and carbon analysis scheme that will provide farmers with nutrient levels in their soils across all fields as well as providing an accurate estimate of the carbon stored in the soils, hedgerows and trees on their farms The scheme will benefit farmers in management of their nutrient applications which will help improve water quality and managing agricultural land more effectively.

The catchment area of Kilclief bathing water is predominately improved grassland, along with arable farming.

Septic tanks also have the potential to cause localised pollution, but there is no evidence to suggest that this is impacting Kilclief bathing water.

#### Other potential sources of pollution

Other sources of pollution exist in this bathing area, these include;

- Dogs
- Horses
- Litter
- · Fly tipping

All issues have been addressed through local signage to ensure that these controllable causes of pollution do not affect the bacteria content of the water.

NIEA have compiled the River Basin Management Plan, which takes an integrated approach to the protection, improvement and sustainable use of the water environment. This plan identifies existing pollution reduction programmes and additional measures which could be implemented to maintain or improve the water quality.

Kilclief is located in the North Eastern River Basin Management District. A draft of the 2021-2027 river basin management plan can be found here: <a href="https://www.daera-ni.gov.uk/sites/default/files/consultations/daera/Draft%203rd%20cycle%20River%20Basin%20Management%20Plan%20for%20Northern%20Management%20Plan%20for%20Northern%20Morthe

#### **Water Pollution Incidents**

From 2018-2021 there was one confirmed incident of pollution in the Kilclief area.

## What should I do if I see a pollution incident?

If you see a water pollution incident, you should immediately contact NIEA through the Emergency Water Pollution Hotline, which is operated 24 hours.

#### Phone: 0800 807060

When a pollution incident is reported or pollution is found to be affecting the water quality of a bathing water, an immediate investigation is instigated.

All possible sources of pollution are checked.

In addition, a resample will be collected to monitor whether the beach is still polluted. Bathing waters may be closed (by local authority or controlling body) until the water quality has improved and levels of bacteria are within mandatory standards.

## Macro-Algae, Phytoplankton and Cyanobacteria (blue-green algae)

Kilclief bathing water is not at risk of a proliferation of macro-algae, phytoplankton or cyanobacteria (blue/green algae).

#### Daily water quality forecasts

There is presently no facility to predict bathing water quality on a daily basis. However, the general advice remains: do not bathe during or for up to 2 days after heavy rainfall events.

#### **Contact details**

For general information about bathing waters:

**DAERA** 

Marine and Fisheries Division 17 Antrim Road Tonagh Lisburn

Lisburn BT28 3AL

Email: Marine.InfoRequests@

daera-ni.gov.uk

Phone: 028 9262 3244

Water Pollution 24hr Hotline

Phone: 0800 807060

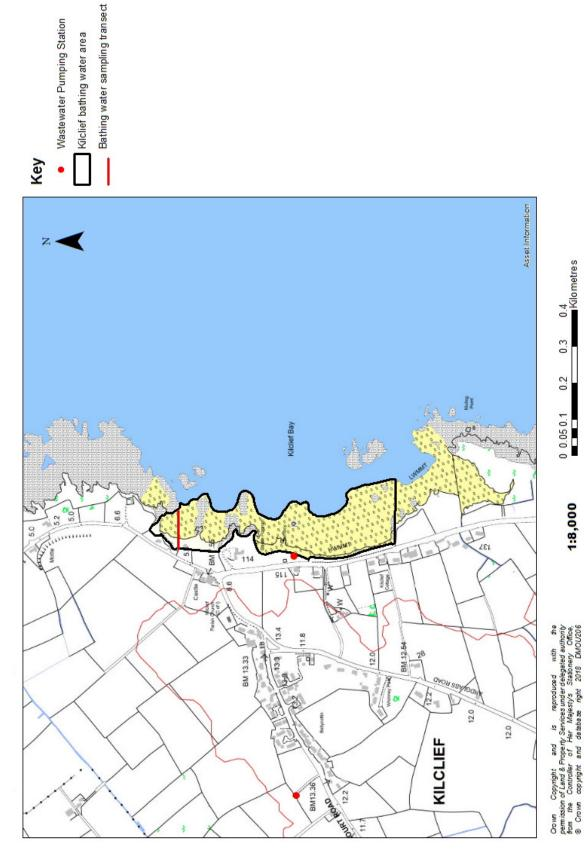
**Local Authority** 

Newry, Mourne and Down

District Council
Downpatrick Office
Downshire Civic Centre
Downshire Estate
Ardglass Road
Downpatrick
Co. Down
BT30 6GO

Phone: 0300 013 2233

**Potential Pollution Sources** Kilclief Bathing Water -



0.4 Kilometres

0.3

0.2

0 0.05 0.1

0.32 Kilometres

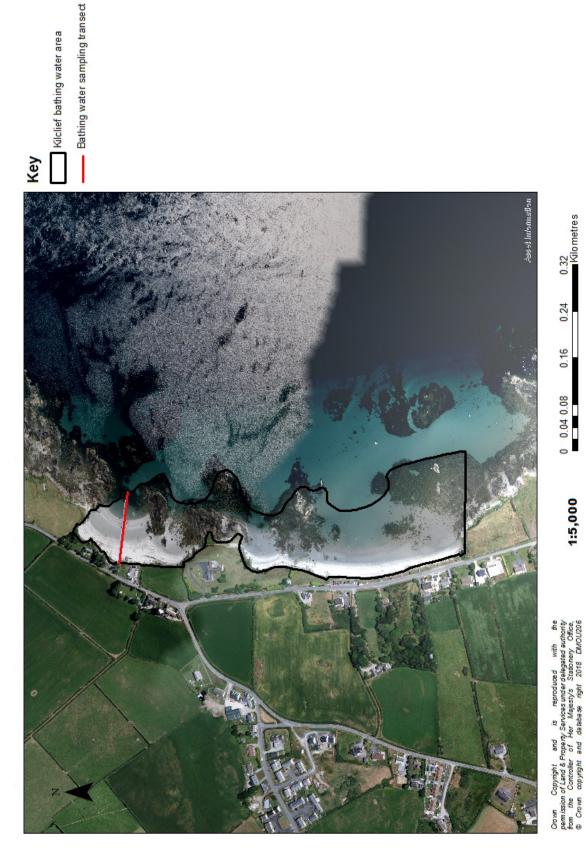
0.24

0.16

0 0.04 0.08

1:5,000

EC Bathing Water Sample Location Kilclief Bathing Water -Map 2



Department of Agriculture, Environment and Rural Affairs Marine and Fisheries Division 17 Antrim Road Tonagh Lisburn BT28 3AL

Water Pollution Hotline: 0800 807060

Email: Marine.InfoRequests@daera-ni.gov.uk



