# Bathing Water Profile Portstewart

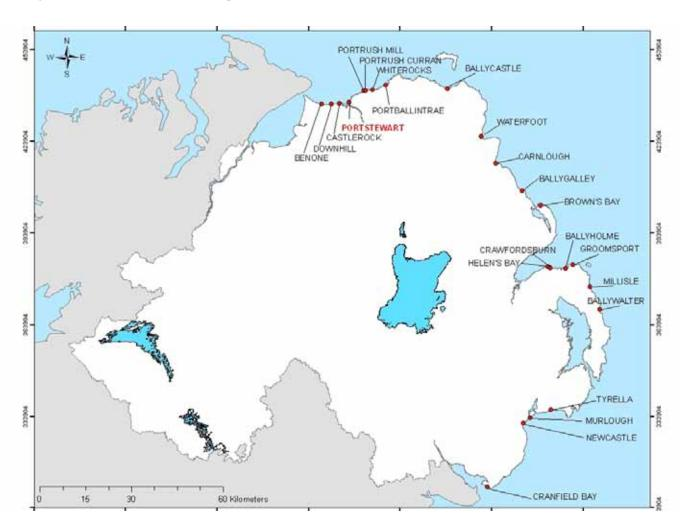
May 2016











#### Map of Northern Ireland's Bathing Waters 2016

### **Background to Bathing Water Profiles**

This is one of a series of profiles which cover all 23 of Northern Ireland's identified bathing waters. These are the most popular of our bathing areas and have been 'identified' as part of a network of European bathing sites.

The purpose of the bathing water profile is to help the bather to make an informed choice before bathing. The profile gives information on the physical, geographical and hydrological characteristics of the bathing water while assessing the possible pollution risk at the site. Bathing water profiles are a European requirement, under the 2006 Bathing Waters Directive (www.daera-ni.gov.uk/articles/bathingwater-quality). It is our intention to review the profiles annually. All of our bathing waters are monitored on 20 occasions during the bathing season. In Northern Ireland the season runs between 1st June and 15th September each year. Bathing waters are tested for bacteria which indicate faecal contamination. Results are published weekly to bathing water operators and to the NI Direct website (www.nidirect.gov.uk). Waters are then classified annually as Excellent, Good, Sufficient or Poor as defined by the European Bathing Water Directive, 2006.

#### **Key Information**

Bathing Water Name	Portstewart Bathing Water
EU bathing water ID number	UKNO4_48900
Location	UK/Northern Ireland/County Londonderry/North Coast
Year of identification	1993
Local council area	Causeway Coast and Glens Borough Council
Bathing Water Operator	The National Trust
Description of bathing beach	Sand, approximately 3 kilometres in length
Monitoring Point	At east end near main access point, C 8087 3677, (Map 2)

#### A Description of Portstewart Strand and the surrounding area

Portstewart bathing water is a popular tourist destination located on the north coast of Northern Ireland. The beach is approximately three kilometres in length and runs from the mouth of the River Bann (Barmouth) on the west side to cliffs on the east side.

The bathing beach is comprised entirely of sand backing onto an extensive sand dune system which runs the length of the beach. The dune system on the western side of the beach stretches back to the River Bann and on the eastern side the sand dunes overlap into a golf course and end at a rocky outcrop with minor cliffs leading to the town of Portstewart. The sand dunes have been designated an Area of Special Scientific Interest and are within the Bann Estuary Special Area of Conservation. The National Trust owns both the upper beach and a section of the approach road which is the principal access point. In addition the Trust, has a management lease from the Crown Estate, to manage the beach between the mean high and low water marks.

The catchment area for this bathing water consists of improved grassland with neutral grass and arable horticulture. The geology of this region is mainly tertiary basalts with underlying cretaceous and Jurassic.

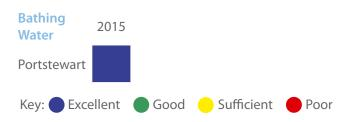
The River Bann flows out to sea at the western end of the beach through the Barmouth (see Map 1). The River Bann flows primarily through rural areas with agriculture being the main land use, draining some 40% of Northern Ireland. However it also flows through several towns including Coleraine, Portglenone and Toome.

The main area of population affecting the bathing area is the coastal town of Portstewart, which is located to the east. This town has a population of approximately 8,000, although during the summer season this is boosted by large numbers of holiday makers. The town of Coleraine (pop. 24,000) is located to the south of the bathing area. This town may not directly affect the bathing area but as the River Bann runs directly through the town it may therefore indirectly affect the water quality.

### Bathing Water Quality History at Portstewart

Portstewart bathing water was identified in 1993. Monitoring and reporting is carried out by DAERA Marine and Fisheries Division.

#### Portstewart Bathing Water Quality 2015



In 2015 the 1976 Bathing Water Directive was replaced by the European Bathing Water Directive 2006/7/EC. This revised directive introduced more stringent bathing water standards. Bathing Waters are classified as Excellent, Good, Sufficient or Poor (see above). This classification is based on a statistical assessment of results from the last four years.

All of Northern Ireland's water quality objectives are set out in River Basin Management Plans (www.daerani.gov.uk/topics/water/river-basin-management). Within the Programme of Measures in the River Basin Management Plans there are a number of measures which relate to the protection of Bathing Waters.

## Potential sources of pollution and measures to reduce the impact at the bathing water

It should be noted that weekly compliance at Portstewart bathing water is generally Good or Excellent.

The potential sources of pollution have been split into three main categories. These are waste water (sewage) treatment works discharges, waste water systems in urban areas and rural source pollution, including agriculture.

DAERA Marine and Fisheries Division work with NIEA and other Departments to identify and resolve sources of pollution.

#### Are there Waste Water Treatment Works in the vicinity of Portstewart beach?

There is a major waste water treatment facility between Coleraine and Portstewart with an outfall approximately 1 km off the coast (see Map 1), to the east of Portstewart. This treated waste water outfall is approximately 4 km from the Portstewart bathing water. The works treats waste water from the wider Portrush, Portstewart and Coleraine area. The waste water receives secondary treatment.

### Are there other risks of pollution from waste water systems?

Portstewart town is a very popular seaside location attracting large numbers of visitors during the summer season. This urbanisation is a potential source of pollution, especially during and after periods of prolonged or heavy rainfall. In the event of very heavy rainfall a collection system may not be able to deal with all of the flow received. A portion of the contents of the collection system may overflow to a waterway under storm conditions. This is why there is general advice not to bathe during or up to 2 days after such rain. The municipal collection and treatment of waste water has the potential to cause pollution because all collection systems must be designed to overflow in periods of extreme wet weather or following failure of a pump system. If systems are not designed in that way, then sewers may overflow into residential areas. Within the Portstewart and Coleraine area there are combined sewer overflows, emergency overflows and sewage pumping stations with associated emergency overflows. All of these are shown on Map 1. NIW has in the past made significant improvements

to the sewer system in this area.

In order to reduce the potential for pollution in the water environment from these systems NIEA requires that all current and proposed systems meet the requirements of the Urban Wastewater Treatment Directive (www.daera-ni.gov.uk/publication/wastewater-treatment-works-discharges-and-ec-urbanwaste-water-treatment-directive) and the Water Framework Directive (WFD).

During the expansion of any urban area, there is the potential for misconnections between the sewer system and surface drains, which may allow untreated wastewater to enter the water environment. When these become apparent, NIEA pursues them as pollution incidents.

A further measure in tackling urban pollution is through the use of sustainable urban drainage systems (SUDS), which NIEA encourages through its SUDS Strategy. Other measures include compliance with the Northern Ireland Water Order 1999 and implementation of Pollution Prevention Guidelines (www.netregs.org.uk/library\_of\_topics/pollution\_ prevention\_guides.aspx).

### Are there risks from agriculture and rural activities?

Agriculture is a major industry in Northern Ireland and the wider catchment area inland of Portstewart has a significant amount of improved grassland containing neutral grass and arable horticulture. Areas within the catchment where agriculture is the dominant land use may be subjected to inputs from chemical fertilisers and organic wastes which can contribute to pollution problems in the surrounding area. Prolonged periods of rainfall can cause surface runoff of these organic wastes, such as animal slurries, contributing to the bacteria content in the water environment.

The Nitrates Action Programme Regulations (Northern Ireland) 2010 (previously the Nitrates Action Programme Regulations (Northern Ireland) 2006) and the Phosphorous (Use in Agriculture) Regulations (Northern Ireland) 2006 were introduced to improve the use of nutrients on farms and as a result improve water quality throughout Northern Ireland. The effectiveness of these regulations is continually reviewed through monitoring, enforcement and education.

Septic tanks also have the potential to cause localised pollution, but there is no evidence to suggest that this is impacting Portstewart Strand.

### Are there other potential sources of pollution?

Other sources of pollution exist in this bathing area, these include;

- Dogs
- Horses
- Litter
- Fly tipping

All issues have been addressed through local signage to ensure that these controllable causes of pollution do not affect the bacteria content of the water.

NIEA have compiled River Basin Management Plans, these take an integrated approach to the protection, improvement and sustainable use of the water environment. Each plan identifies existing pollution reduction programmes and additional measures which could be implemented to maintain or improve the water quality.

Portstewart is located in the North Eastern River Basin Management Plan - further details can be found at www.daera-ni.gov.uk/publications/north-easternriver-basin-management-plan-2015-2021

### Is there evidence of short term water pollution events at Portstewart?

Between 2012-2015 there were five confirmed water pollution events within 3kms of the bathing water. Four of these events occurred during the bathing seasons.

### What should I do if I see a pollution incident?

If you see a water pollution incident, you should immediately contact NIEA through the Emergency Water Pollution Hotline, which is operated 24 hours. Phone: 0800 807060

When a pollution incident is reported or pollution is found to be affecting the water quality of a bathing water, an immediate investigation is instigated. All possible sources of pollution are checked. In addition, a resample will be collected to monitor whether the beach is still polluted. Bathing waters may be closed (by local authority or controlling body) until the water quality has improved and levels of bacteria are within mandatory standards.

### Macro-Algae, Phytoplankton and Cyanobacteria (blue-green algae)

Portstewart bathing water is not at risk of a proliferation of macro-algae, phytoplankton or cyanobacteria (blue/green algae).

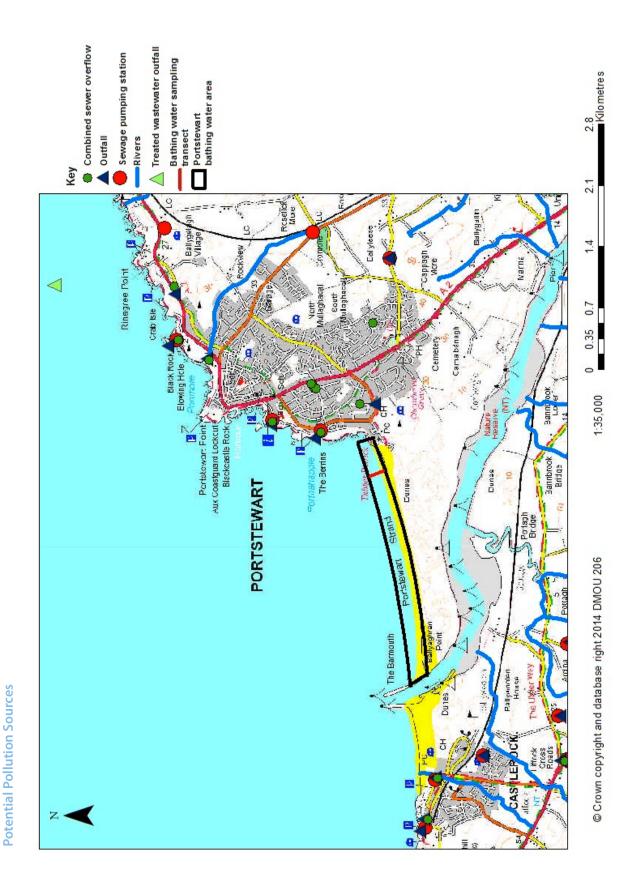
#### Daily water quality forecasts

There is presently no facility to predict bathing water quality on a daily basis. However, the general advice remains: do not to bathe during or for up to 2 days after heavy rainfall events.

#### **Contact details**


For general information about bathing waters:

DAERA	Marine and Fisheries Division 17 Antrim Road Tonagh Lisburn, BT28 3AL
	Email: Marine.InfoRequests@ daera-ni.gov.uk
	Phone:028 9262 3244
Water Pollution 24hr Hotline	Phone: 0800 807060
Local Authority	Causeway Coast and Glens Borough Council, Cloonavin 66 Portstewart Road, Coleraine, BT52 1EY
	Phone: 028 7034 7034
Bathing Water Operator	The National Trust Portstewart Strand Visitor Centre 118 Strand Road Portstewart, BT55 7PG.
	Phone: 028 7083 6396



Map 1

Portstewart Bathing Water -



Department of Agriculture, Environment and Rural Affairs Marine and Fisheries Division 17 Antrim Road Tonagh Lisburn BT28 3AL

Water Pollution Hotline: 0800 807060 Email: Marine.InfoRequests@daera-ni.gov.uk

ISBN: 978-1-84807-630-3



